STATE OF FLORIDA

COUNTY RESOLUTION ON USE OF SECONDARY ROAD FUNDS

77 - 152

YEAR 77-78

COUNTY Nassau

WHEREAS, under the provisions of Section 206.47, Florida Statutes and Section 9, Article XII Constitution of the State of Florida, the Florida Department of Transportation will receive a portion of the surplus of this County's pro-rata share of the 5th and 6th cent gasoline tax to be used within this County; and

WHEREAS, under the provisions of Section 339.08 and Section 339.081, Florida Statutes, the expenditure of such funds shall be as prescribed by regulations of the Department and pursuant to an adopted resolution by this Board of County Commissioners; and

WHEREAS, under the provisions of Section 334.21, Florida Statutes, the County is required to submit to the Department of Transportation a plan of work for the construction and maintenance of roads and streets within its jurisdiction for the five-year period beginning $\frac{77-78}{}$

NOW, THEREFORE, BE IT RESOLVED AS FOLLOWS:

- 1. That the Florida Department of Transportation is hereby requested to use the aforesaid funds for the purposes and projects listed in EXHIBIT "A" attached hereto and made a part hereof and that the Department consider the listed items in accordance with priorities shown and to the extent of available funds in the preparation of its annual program of work for the above-listed fiscal year with the remaining requests constituting a continuing program to be scheduled in accordance with estimated available funds during the succeding four years.
- 2. That the actual scheduling of work by the Department on the requested projects be in the order of priorities listed insofar as is practicable, but not to the extent of retarding the whole program or precluding the grouping of similar type projects in one construction contract.
- 3. That allocations and expenditures of funds by the Department shall not be restricted by an estimate of cost shown herein, and that

this Board concurs in the use by the Department of any available funds necessary incidental to making those road projects listed in Exhibit "A" fully operating facilities within the termini described in said Exhibit, and as shown on the accompanying map.

- 4. That if, at any time, this County's secondary funds programmed allocations become over or under-programmed in the amount of 10%, the Department will adjust the Secondary program with the approval and recommendations of this Board to bring said program into balance.
- 5. That the methods and standards employed by the Department for the determination of major improvement features, including specific alignment, types and width of pavement, types of materials, and the Department's standard specifications for construction are concurred in and approved by this Board.

PASSED	AND	DULY	ADOPTED	IN	OPEN	SESSION	February	22;	1977

BOARD OF COUNTY COMMISSIONERS OF NO. Sa & COUNTY, FLORIDA

BY John F. Constrong Se.

ATTEST:

ر سر دن SECTION 11. This board requests that the following listed liene be considered in this County's continuing five-year program for the use of Secondary Road Lunds. It is understood that the Department will program the following listed projects in order of priority and subject to the availability of funds.

Į.,	v	T 1	τ	D	т	m	11	٨	1
۲.	χ	ΗĮ	-1	13	- 1		• • •	н	,

Nassau	COUNTY
--------	--------

PRIORITIES FOR FIVE-YEAR SECONDARY ROAD PROGRAM

FOR YEARS 1978 THROUGH 1982

PRIORITY	BUDGET ITEM #	STATE JOB NO.	STATE ROAD NO.	LENGTH OF PROJECT	DESCRIPTION OF PROJECT	TYPE OF WORK	ESTIMATED COST
1			200		S.R. 15 to Duval County Line	R/W	
2			S-121	1.4	(Rewis's Store to S.R.S-121 to S-108 Carole's Corner)	Resurface	
3			S-121	2.3	Boulougne, U.S. #1 South 2.3 Miles	11	and the second
4		Andrew Market Charles and Charles (Market Charles and Charles Andrew Andrew Andrew Andrew Andrew Andrew Andrew	S-1,21	11.0	S.R. #2 South 11.0 Mi. to Resurface Pro	j . * *	·
5			S-115		Sidewalk for School	Sidewalk	
6			14th St. Ext.	0.5	End of Pavement to Cunutte Road	Construction	kitaki - 18-70 aw 18-80 kitawia 1903-1904, matang apamanyan pantanggan, ancara sabir s
7			S-115 Ext.	4.0	Hilliard S. City Limits to 4.0 Mi. S.	11	
8			Musselwhite	2.0	S.R. 15 to 2.0 Mi. N.E.	11	ر - در در در در استان استان با در در استان در
9		er så nyambanika-kurik krisik Sirik	Ford Road	1.3	S.R. 200 E. to 1.3 Mi. East		
10		a marindosell'i description dell'indicato di se seggiorne dell'indicato di seggiorne dell'indicato dell'	Bismark Road	0.7	Intersect w/Circle Drive to 0.7 East	11	an all production that the second section of the second section of the second section of the second section of
11			Simmons Road	1,25	From pt. E. of S-105A East to A1A	tt	na a Marian kan a dina a dina angan kan kan kan kan a na angan kan kan a na angan kan kan a na angan kan kan a
12			Edward's Fish Camp Road	2.0	S.R. 200 S. to Edward's Fish Camp	f1	
13			Kings Ferry Rd.	3.5	End of pavement S.R. S-121 A N.W. to S.R. S-115	11	aantaraanipud ku paragiik ka plantikiar alliisid ju, aga ya jiji. Aga waa pa a pa ga ga jiji yayaya sasana k
14	and the second s		Middle Road of Horseshoe Rd.	1.3	S.R. S-121 to 1.3 Mi. East	t1	
15			Chester Road	1.0	From S.R.S-107 to 1.0 Mi. South	11	

SECTION II. This board requests that the following listed items be considered in this County's continuing five-year program for the use of Secondary Road Funds. It is understood that the Department will program the following listed projects in order of priority and subject to the availability of funds.

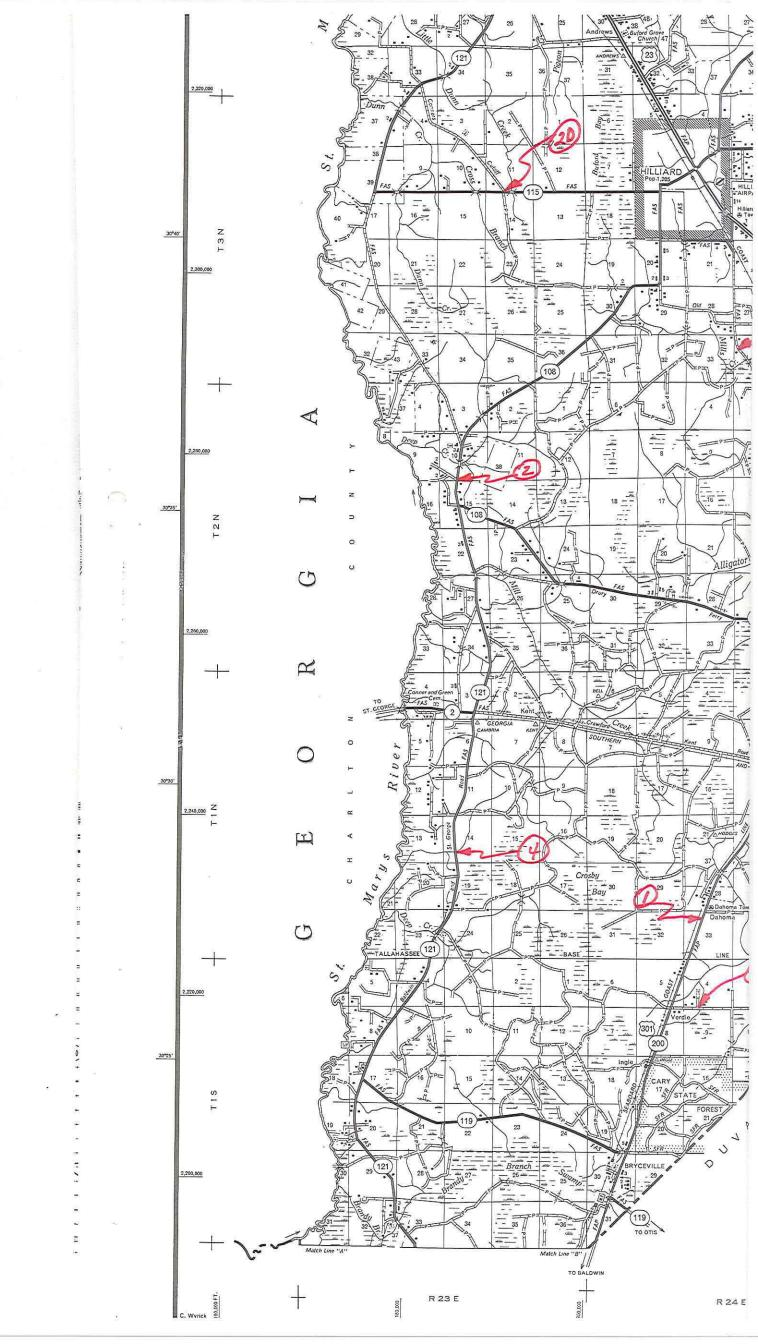
EXHIBIT "A"

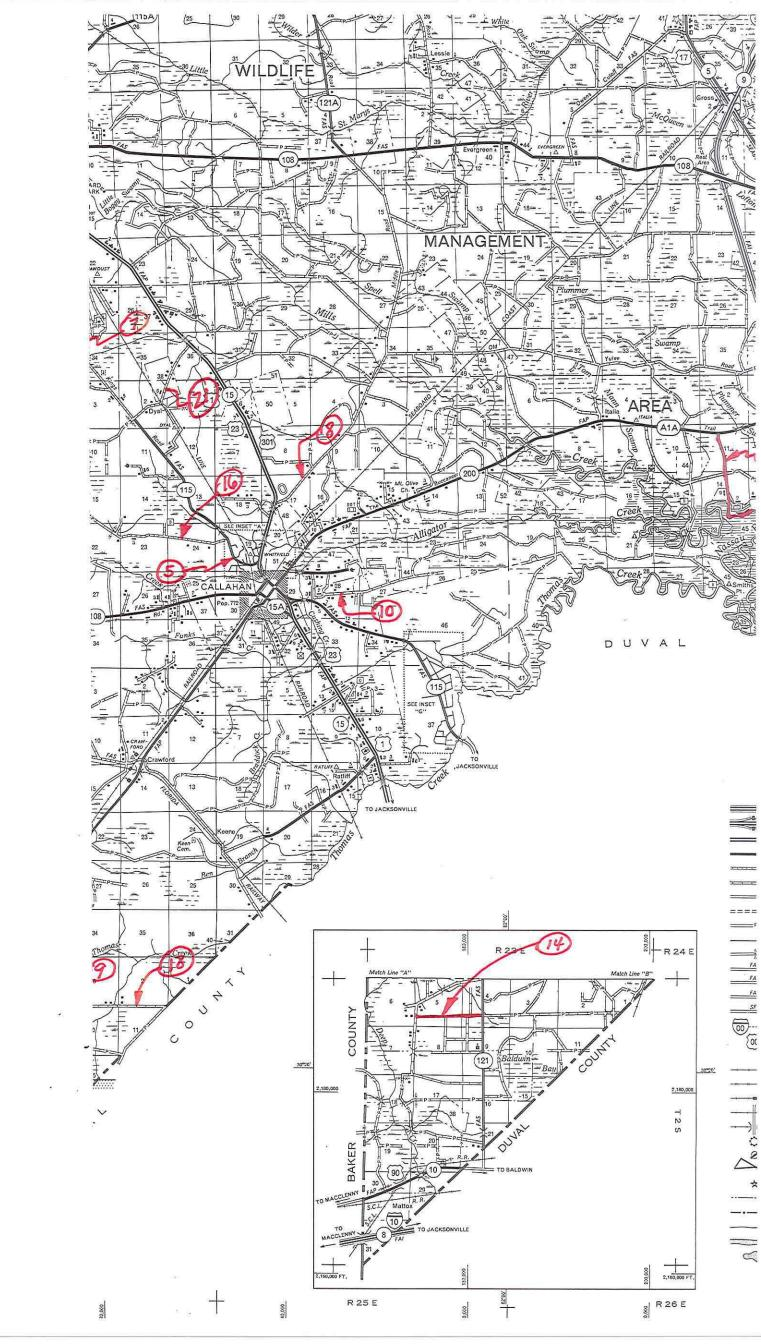
Maccan	COUNTY
Nassau	COUNTI

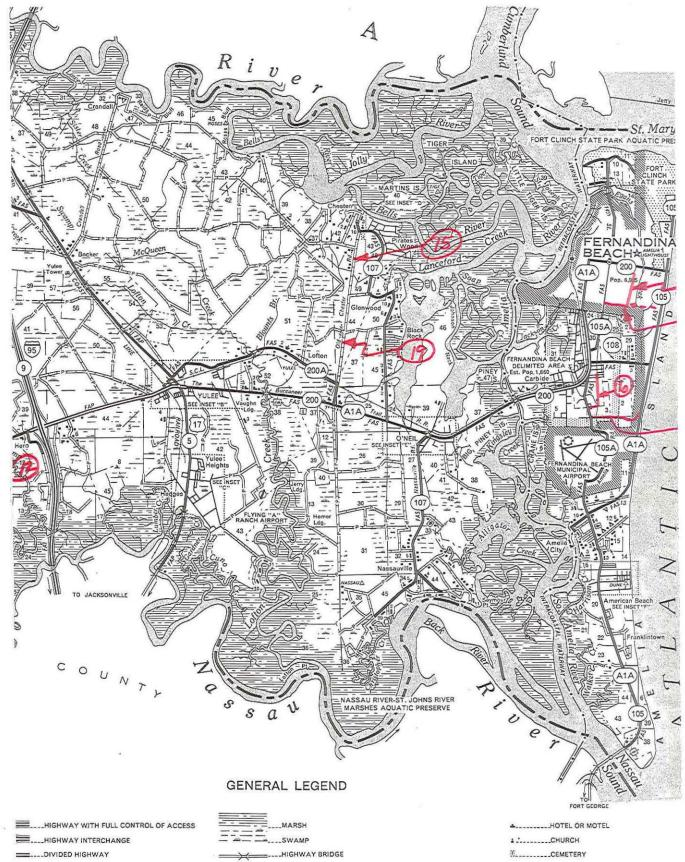
PRIORITIES FOR FIVE-YEAR SECONDARY ROAD PROGRAM

FOR YEARS 1978 THROUGH 1982

PRIORITY	BUDGET ITEM #	STATE JOB NO	STATE ROAD NO.	LENGTH OF PROJECT	DESCRIPTION OF PROJECT	TYPE OF WORK	ESTIMATED
16			Quail Road	1.3	S.R. S-115 to 1.3 Mi. West	Construction	
17			Jasmine St.	1.5	S.R. S-105A E. and N. to High School	11	
18			Extension to Ford Road	2.0	Point 1.3 Mi. East to Duval Co. Line	11	and the first the second secon
19			Extension to Chester Road	2.3	From Pt. South S-107, South S-200A	11	and the last region are the same are an
20	муринде сумпальтурын каналагын түү үү бүй бүрүн канаматын канаматын канаматын канаматын канаматын канаматын ка		Bay Road	6.0	From S-108 West to S-121	Resurface	productions of processing leading to the second processing and the second processing to the seco
21			Dyal Road	2.0	From S.R. 15 to S-115	Construction	
22			Jasmine St.	1.5	From S-105A East to S.R. A1A	11	vidilia diskining sam vidili di seleta geograpiya ngambang pangang samaning .
			,				in the second
							a profession of
The second secon	grapping and manifest the state of the state			The continues and the control of the			
And the second s			and the second s	anganingan nganggangan na district timan nganggangganggangganggangganggang (tim ritis timan nggati sa dam			
i i			The state of the s				







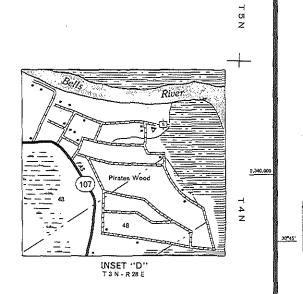
SOIL, GRAVEL OR SHELL SURFACED ROAD GRADED AND DRAINED ROAD ___UNIMPROVED ROAD ==---PRIMITIVE ROADSTREETS IN INSET OR DELIMITED AREAS -___EXTENSION OF LOCAL ROADS WITHIN CITIES ----FEDERAL AID INTERSTATE HIGHWAY ____FEDERAL AID PRIMARY HIGHWAY _____FEDERAL AID SECONDARY HIGHWAY ____STATE FOREST ROAD -INTERSTATE HIGHWAYU.S. NUMBERED HIGHWAY 00 --- STATE HIGHWAY ___RAILROAD ----DOUBLE TRACK RAILROAD ___RAILROAD STATION ---- GRADE CROSSING _RAILROAD BELOW_COMMERCIAL OR MUNICIPAL AIRPORTLANDING AREA OR STRIP ----RUNWAYS ____LIGHTHOUSE ____CANAL OR DRAINAGE DITCH ___INTRACOASTAL WATERWAYNARROW STREAM

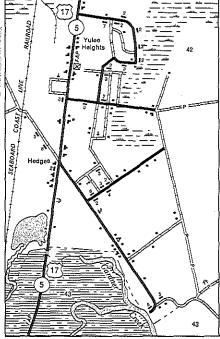
WIDE STREAM

....LAKE, RESERVOIR OR POND

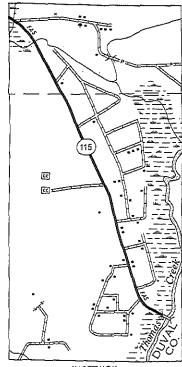
____SMALL BRIDGES CLOSELY SPACED ___DRAWBRIDGE ----HIGHWAY GRADE SEPARATION ----STATE BOUNDARY LINE COUNTY BOUNDARY LINE ___EXTENDED TOWNSHIP LINE (NOT SURVEYED) ___LAND GRANT LINE ___LAND SECTION LINE RESERVATION, FOREST OR PARK BOUNDARY ...LOCATION OF INSET WITHIN MAP @----COUNTY SEAT O-----OTHER CITY OR VILLAGE CORPORATE LIMITS DELIMITED AREA, POPULATION EST. ☆_____WELCOME STATION SP____SMALL PARK WP.____WAYSIDE PARK WAYSIDE PARK WITH BOAT RAMP BOAT RAMP A.....PICNIC GROUND A....ATHLETIC FIELD A....BATHING BEACH A....CAMP SITE, TRAILER PARK ____CAMP OR LODGE DWELLINGGROUP OF DWELLINGS APARTMENT COMPLEX OR CONDOMINIUM WITH TOTAL UNITS SEASONAL DWELLING GROUP OF SEASONAL DWELLINGS

WEIGHT STATION L....BUSINESS SAWMILL GROUP OF STORAGE TANKS ____DAIRY M.....NURSERY ----POST OFFICE SCHOOL CIVIC OR FRATERNAL BUILDING AGRICULTURAL INSPECTION STATION LOOKOUT TOWER DEPARTMENT OF TRANSPORTATION C *____PATROL OR POLICE STATION ☑.....AUTOMOBILE INSPECTION STATION FIRE STATION GOLF COURSE COUNTRY CLUB YACHT CLUB OR MARINA O_____FAIR GROUNDS, RACE COURSE OR RODGARBAGE DUMP AUTO JUNKYARD OTHER JUNKYARD -----POWER SUBSTATIONCOMMUNICATIONS FACILITY x-x-LOCKED GATE OR FENCE ____DIRECTIONAL ARROW LOCATION OF SYMBOL

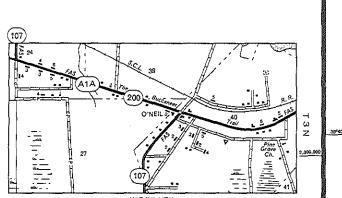




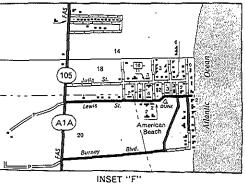
INSET "C" T 2 N - R 27 E



INSET''G'' T1N,T2N-R25E



INSET "E" T 2 N - R 28 E



T 2 N - R 28 E

I his map was compiled from U. S. Goological Survey quadrangle maps, General Land Office plats, aerial photography flown November, 1959, road inventory surveys in June, 1972, and other map data. •∜ 22 Z

2,260,000

☐ Z 2.240,000

This map was prepared on the transverse Mercator projection, East Zone, Florida system of plane coordinates.

The railroad station symbol as shown on this map does not necessarily denote the presence of a depot or like facility. It may be only a poin designated for the receipt or delivery of freight such as a platform or siding.

Portions of railroads and other secondary sym bols are omitted in order to show topography

In congested rural areas local roads are indicated by a single line only. For details refer t insets prepared for this county.

No attempt has been made to show all drain age canals and ditches.

Consus for 1970.

be destribled by name on this county.

GENERAL HIGHWAY MAP

NASSAU COUNTY

FLORIDA

PREPARED BY THE
STATE TOPOGRAPHIC OFFICE
FOR THE
DIVISION OF PLANNING AND PROGRAMMING
STATE OF FLORIDA